


SITE NAME: Address	Verdin Park with Northwich Infirmary, formerly Winnington Bank House				
Unitary Authority:	Cheshire West and Chester				
Parish:	Northwich				
Location:	Northwich town centre, west of the confluence of the Weaver and Dane rivers				
Grid Ref:	SJ 655 738				
Owner:	Northwich Town Council				
Recorder:	BM	Date of Site Visit	24.06.2020	Date of Report:	12.03.21
	JW		28.01.2021	-	

### **Historic Images**



### 1. Castle Street, 1880 to 1900 showing the hollow way noted on Burdett's County Map

1777 (A)

Facebook - Northwich and Surrounding Area's Past and Present Nostalgia (NSAPPN)



## 2. Dr Brown's House on Castle Street

showing the site that was to become Verdin Park. Dr Brown's House was later subject to subsidence and demolished.



### 3. Winnington Bank House, now Victoria Infirmary


12.10.1891 by Thomas Birtles Courtesy Cheshire Image Bank

Note the wrought iron verandah with seats positioned to enjoy the easterly view.



### 4. Victoria Infirmary 2020

The alignment of the historic drive has been retained.



## 5. Victoria Infirmary seen from Verdin Park

Park railings separate the grounds of the infirmary from the park, enclosing a flag pole and a large boulder.



6. The large boulder remains beside the infirmary car park



### 7. Winnington Bank House, now Victoria Infirmary

12.10.1891 by Thomas Birtles Courtesy Cheshire Image Bank

This photo shows some of the kitchen garden walls and lawns west of the house.



**8. The Lodge**Lilywhite Ltd Brighouse, n.d. Facebook (NSAPPN)



9. The Lodge 2020



10. An image of the brine baths showing the timber frame construction, the north entrance, four roof dormers and a cupola surmounting the ridge. The members of the public include elegant people and a working woman with a basket suggesting that the parks and its facilities were there for everyone.


Facebook (NSAPPN)



# 11. Verdin Baths and Verdin Park from near the River Weaver.


The baths appear silouetted on the skyline with the statue of Robert Verdin to the right. The steep path to Weaverham and park gates can be seen beside a property that accommodated the park keeper.

Facebook (NSAPPN)




### 12. Postcard 'Subsidence and Landslip February 19<sup>th</sup> 1903, Northwich'


The baths are visible in the top left hand corner of the photograph suggesting that the subsidence occurred somewhere near the Castle Street entrance to the park.



13. A postcard of the brine baths after 1904 showing the extension.



14. The eastern elevation of the baths with subsidence in the foreground. The chimney has gone. Facebook (NSAPPN)




15. Detail of the relief – terracotta by Jabez Thompson? Facebook (NSAPPN)



**16. Subsidence on the slopes of Verdin Park** *Facebook (NSAPPN)* 




**17.Collapse adjacent to steps in the park**, possibly the same area as 16. CALS, Colin Lynch Archive



**18.Statue of Robert Verdin** *Northwich Guardian, 5<sup>th</sup> October 1889* 



19. Relocated statue of Robert Verdin



20. Postcard of Verdin Park overlooking the town Facebook (NSAPPN)




21. Postcard of Verdin Park overlooking the town Facebook (NSAPPN)



22. View east to St Helen's Church, Lostock works and the Pennine Hills



23. View north beside Castle Street



Verdin Park



<u>Please note</u> that this report contains the research and recording information available to Cheshire Gardens Trust at the time. It does not purport to be the finite sum of knowledge about the site as new information is always being discovered and sites change.

#### Copyright notice ©

All rights reserved. This work is part of ongoing research by Cheshire Gardens Trust. No part of this work may be reproduced, stored in a retrieval system or transmitted in any form or by any means without prior permission from Cheshire Gardens Trust.